

Twin Lakes Park & Deer Lake Highlands History






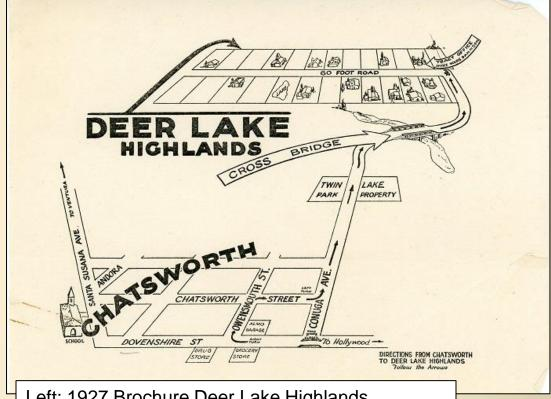
Left: 1927 Brochure Twin Lakes Park

Above: Entrance to Twin Lakes Park on Mayan Drive

(source: 1937 LAPL photo)

Twin Lakes Park & Deer Lake Highlands History






Left: 1927 Brochure Deer Lake Highlands


Above: 1927 Directions to Deer Lake Highlands

Local Real Estate Developments in the Roaring 20's

- Girard 1923,
 Turkish Theme,
 now Woodland
 Hills
- Santa Susana
 Hills 1924, Cabin
 Sites near
 Corriganville
- Twin Lakes Park
 1927, Mayan/Aztec
 Theme
- Cabin Sites 1927, now Lake Manor and Box Canyon







Twin Lakes & Deer Lake Highlands History

Topics to be covered

- An Overview Twin Lakes Park and Deer Lake Highlands (today Deerlake Ranch)
- History of Three Homesteaders
- Ownership
- Robert Stacy-Judd Twin Lakes Park Architect
- Sales Brochures
- Postcards and Photographs
- Ads and sales techniques in the 20's
- The History of Twin Lakes and Deer Lake Highlands
- 2015 Deer Lake Highlands History Hike
- Deerlake Ranch construction
- Addendum parcel tract maps, etc....



Left: 1926-01-30 Los Angeles Evening Express, offers a \$200 credit on purchase of a lot.

Right: 1927-04-25 Los Angeles Times, lots from \$100 up.

SOMETHING NEW AND INSPIRING Next Week

TWIN LAKES PARK, will be thrown open to the public. 45 minutes from Hollywood. We will have over 100 sales people. All sales managers & district managers will be selected from the ranks of salesmen. Swimming, Fishing, Boating, Tennis, Dancing, etc.; will be available to every purchaser of a lodge site in this Park. Lots from \$100 up, Makes everyone a prospect, Liberal commission should enable every man to make \$100 per week at least. Apply at 930 NO. WESTERN AVE.

- In 1926, Deer Lake Highlands was advertised directly north of Twin Lakes, with 2,624 lots available. Each lot was approx. 30 by 80 feet.
- In 1927 Twin Lakes Park was opened as a rural resort, and promoted as a retreat for the weekend, season, or holiday. It was subdivided into 816 cabin lots approximately 30 by 75 feet each.

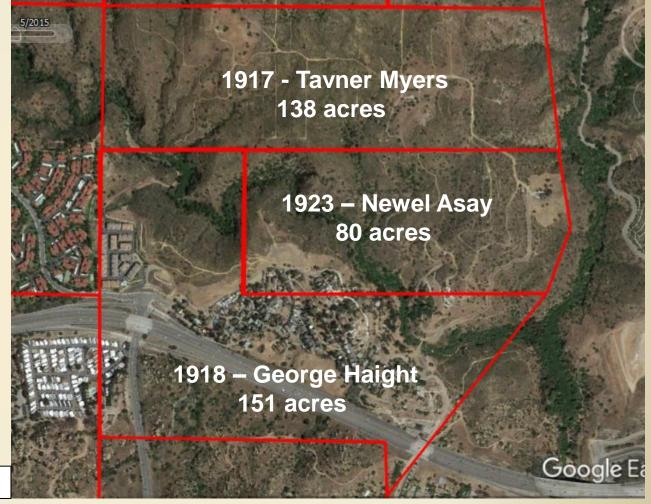
- Although many lots were sold in the first few years in both Twin Lakes and Deer Lake Highlands, development of the lots was slowed by the 1929 Great Depression.
- In 1931 a rural postal route was sought, as the Twin Lakes Park district was changing from a summer resort to a home section, and fifteen families made application for mail service.
- By 1970, approximately 60 homes had been built in Twin Lakes. A devastating fire swept through the community that year and destroyed 30 of the homes.
- By 1989, 98 lots had been developed with single family units. Many of the lots were made up of a combination of small lots. (source: 1989 LA County regional planning report)
- Deer Lake Highlands had only a handful of homes developed on the property.

Twin Lakes Park was named after two man-made lakes:

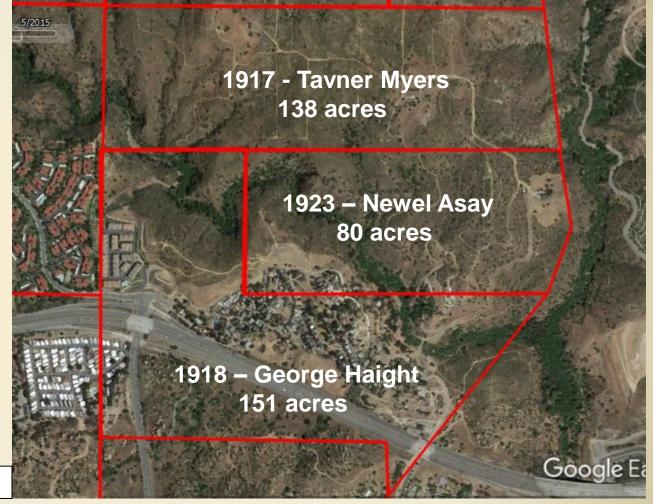
- A 1906 dam/bridge at Devil
 Canyon created the upper lake.
 The dam still exists, but the dam gate was opened in 1948 and has remained open since.
- An 1896 dam at Brown's Canyon was built by the founders of Chatsworth, to supply water to their new 5 and 10 acre lots. It silted up by 1940. That dam still exists, and can be seen at the north end of DeSoto, looking north.



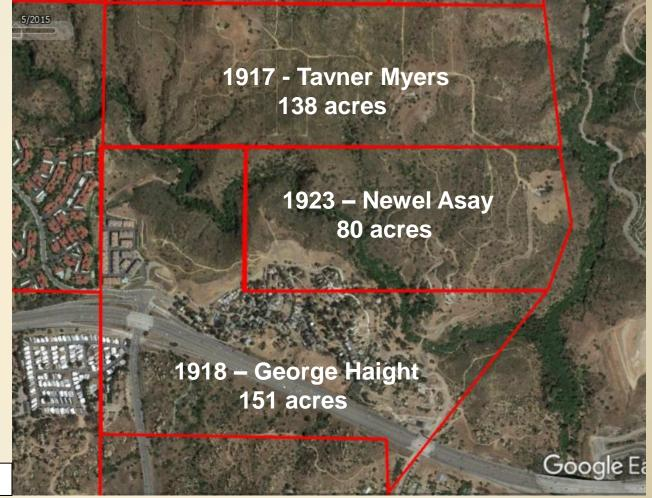
- Three Homestead Parcels totaling 369 acres made up Twin Lakes and Deer Lake Highlands
- The lower two homesteads were Twin Lakes, the upper development was Deer Lake Highlands



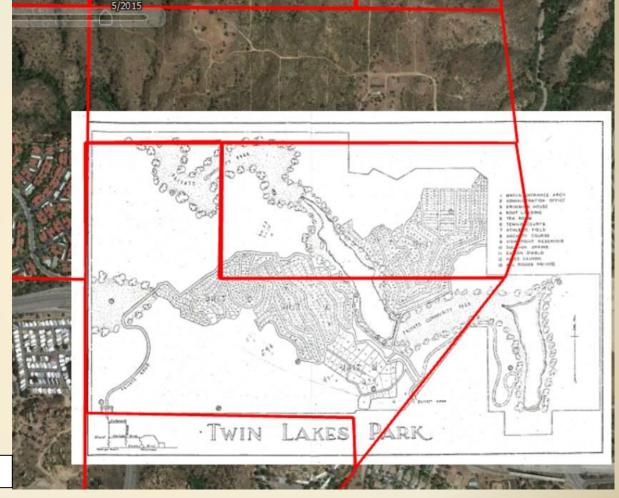
- A theory is that George Haight (an influential attorney from San Francisco) and his friend Newel Asay purchased quitclaim deed(s) from whomever built the 1906 Devil Canyon Dam (and bridge)
- They planned a vacation development based on the lakes and canyon atmosphere.



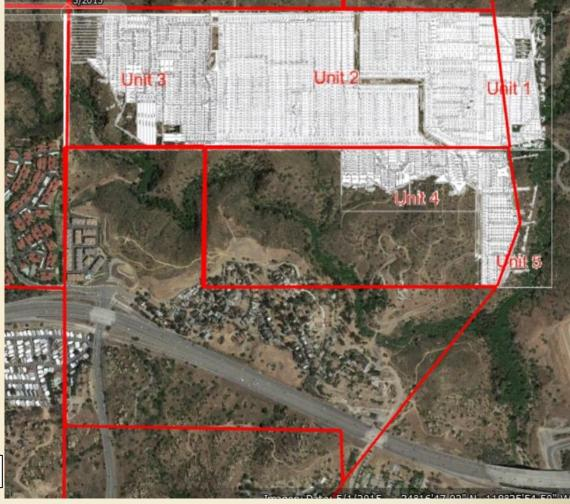
- Victor Gerard (of the 1923 town of Gerard, now Woodlands Hills) was an owner of Twin Lakes with M. Walters and Haight.
 (Surveyor map Unit A Nov 1927)
- Tavner Myers (or subsequent purchasers) recognized the development potential, and created Deerlake Highlands, a similar concept, just north of Twin Lakes on a plateau.



- The overlay of the 1927
 Twin Lakes Park map at right on the homesteader parcels.
- There are 370 lots below Devil Canyon dam, and 446 lots above the dam.
- Access to Twin Lakes
 Park was from Santa
 Susana Pass Rd.
- We will discuss the Twin Lakes Park map in detail later.



- The overlay of the Deer Lake Highland parcel maps at right on the homesteader parcels.
- Note that all 2,624 lots are above the Devil Canyon bridge.



The overlay of both maps

Deer Lake Highlands = 2,624 lots Twin Lakes Park 816 lots 3,440 lots Total

 NOTE: All parcel maps are attached in the Appendix of this presentation



Today

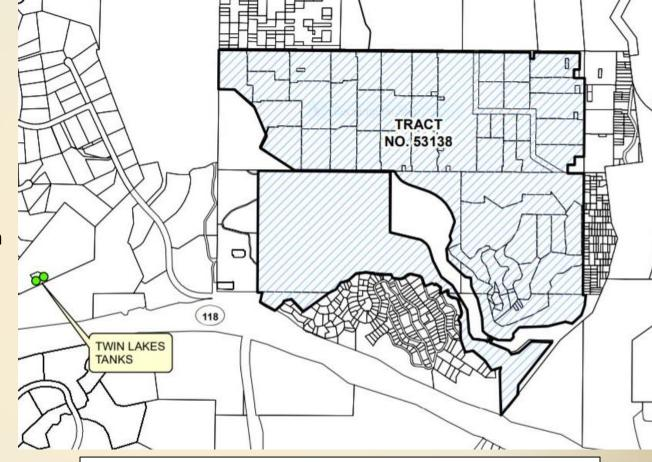
- Construction-in-progress at Deerlake Ranch
- Note two new bridges, Poema Bridge and Canoga Bridge
- The 1906 Devil Canyon Dam/Bridge has been converted to a hiking/horse trail (circled in yellow)



Google Earth Jan 2020 image

Today

- Deerlake Ranch Tract No. 53138
- It is on 233 acres, and will include 314 single-family residential lots, one recreation building, one sheriff facility, and 31 open space/slope lots




Source: LVMWD 2017 Water System Design Report Deerlake Ranch

Today

- Deerlake Ranch Tract No. 53138
- Project Boundaries

Source: 2017-05-02 EIR 4th Addendum

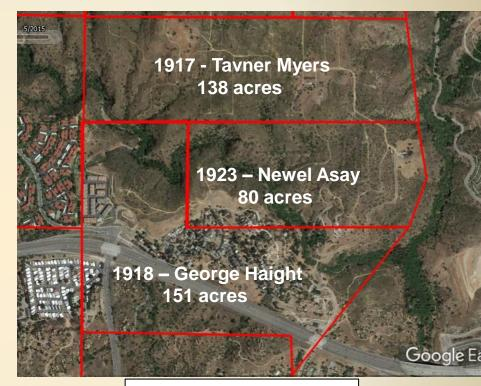




History of Three Homesteaders

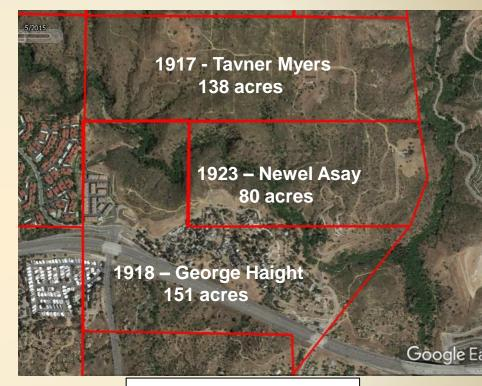
Homesteader History Tavner Myers

- Tavner Myers married Martha Stout in Los Angeles in 1908
- In 1914 they both registered to vote, as farmer and housewife. Their address was "4 miles N Chatsworth". They had 3 young children living with them.
- His 1918 WWI Draft Registration was signed by Carl Iverson.
- In 1920 they own a farm on Lurline in Chatsworth.
- In 1930 he is 50 years old living on Santa Susana, with wife, Martha, and children Hazel, Lora and Tavner. His occupation is real estate salesman.



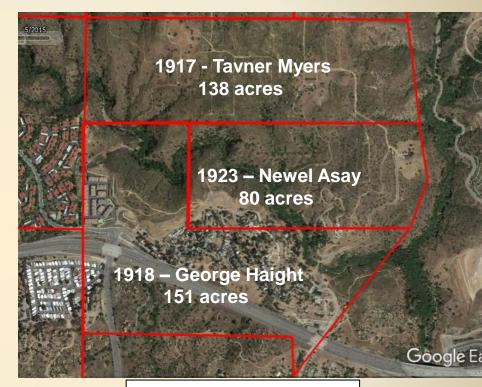
Homesteader History Newel Asay

- In 1911 at the age of 45 Newel Asay marries his 2nd wife Maria in San Francisco. The marriage is witnessed by George Haight's wife Icadora.
- In 1920 his voter registration has him listed at the homestead with his wife Martha "rancher, SE1/4 SW1/4, Sec 6, T2N, R16W, SBM" The 1920 census has him listed as a homestead farmer.
- His son LeRoy Newell Asay can be found in the 1920 Owensmouth High School Yearbook as a student.



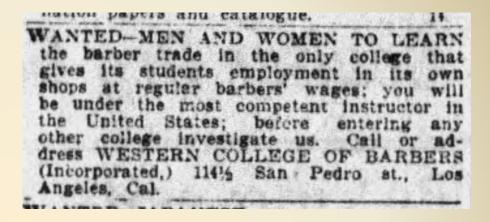
Homesteader History George Haight

- George Haight was born in Oakland and was a successful practicing attorney in San Francisco and Los Angeles.
- He was a member of the prominent Haight family that includes several prominent figures associated with California's Gold Rush and the development of San Francisco and Northern California. The Haight-Ashbury district in San Francisco bears their name.
- In 1908 at the age of 39 he built a 4,200 sq ft home on Adams and Normandie in Los Angeles, that is today <u>LA Historic-Cultural</u> Monument #1044.
- In the 1910 and 1920 Census he is residing at his home at West Adams.

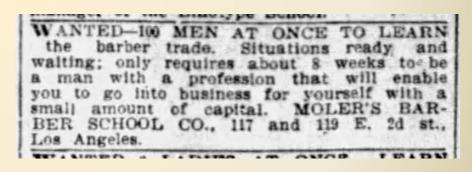


Homesteader History George Haight

- In 1916 he is registered to vote with his wife Icadora as an atty-at-law, Chatsworth, Section 6, Township 2N, Range 16W
- In the 1918 LA Directory he is listed as the manager of the Moler Barber School in Chatsworth.....
 - 1904 LA Directory he is president & mgr of Western College of Barbers.
 - 1910 census, living at Adams and Normandie, his occupation is listed as "Head Manager Barber Supply House"
 - 1911 LA Directory proprietor Moler Barber College




1904-05-13 Western College of Barbers LATimes



1910-08-22 Moler Barber School Ad LATimes

- More history on the Haight family, from a flyer from Raymond Haight's run for governor in 1934.
- George Haight's grandfather, also named George, arrived by covered wagon in 1849 from New York. He built a log cabin in Little Shasta Valley, and had five children. Two of them were carried off by mountain lions.
- Haight mountain, near Shasta, is named after the original pioneer. Haight St, in San Francisco, is named after Henry Haight, a first cousin who was governor of California in 1867-1871



Twin Lakes Park and Deer Lake Highlands Ownership

Twin Lakes Ownership

- A 1928 article announces that G.W. Haight and Fred Ballin purchased the 1000-acre Twin Lakes Park a number of years ago, and have invested \$750,000 in a development program.
- Fred Ballin in 1921 was the president of the Monolith Portland Cement Company in Kern County
- Fishing, boating and swimming in the lakes, recreational facilities in a canyon playground, and a community clubhouse are features of the new park.
- Others mentioned in charge of the project's development:
 - Raymond Haight, George's son, who would later run for Governor of California in 1934
 - Melancthon Walters from Glendale, a real estate subdivider (per a 1924 voter registration)
 - Charles Casey sales manager, previously in charge of Lake Arrowhead properties (1928-04-07 Los Angeles Evening Express)

New Mountain Tract Opened

Following a development program involving more than \$750,000, Twin Lakes Park is now ready for inspection. The park is in the Santa Susana Mountains, one mile north of Chatsworth, and only twenty-five miles from Hollywood.


Easy accessibility and location in the heart of a section famed for its weird and beautiful geological formation, and heavily wooded canyons is said to feature the property. G. W. Haight and Fred Ballin purchased the 1000-acre park a number of years ago, and with R. L. Haight, Melancton Walters and Charles W. Casey are now engaged in the project's development.

Fishing, boating and swimming in the lakes, recreational facilities in a canyon playground, and a community clubhouse are features of the new park, John C. Woods, recently named sales manager of the tract, stated yesterday. Peter L. Ferry is in charge of the improvement program. Domestic water and electricity will be supplied to every residence. The owners have established headquarters at 930 North Western avenue.

1928-03-18 LA Times

Twin Lakes Ownership

- As mentioned previously, Victor Gerard (of the 1923 town of Gerard, now Woodlands Hills) was an owner of Twin Lakes with M. Walters and George Haight.
- The 1923 City of Gerard adopted a Turkish Theme, with mosque towers at Ventura and Topanga Canyon.
- Gerard and Haight may have collaborated to choose a Mayan theme to promote Twin Lakes Park.



- Deer Lake Highlands was owned by the Chatsworth Land and Building Corporation.
- Willard Marble was their office manager at 1054
 South Grand Ave.
- Articles of Incorporation were filed in 1928. The directors were Willard Marble, his wife Marie Sweet, and Paul Friedman
- In 1929, three of their sales agents were arrested by the Better Business Bureau for selling property without a license and under misrepresentation.
- The company was in receivership (bankruptcy) in 1931.

FRESNANS GET Money Back in Realty Deals

Chatsworth Corporation
Makes Returns To
13 Persons

Efforts Of Better Business Bureau Bring Results

More than \$1,000, representing down payments on Southern California real estate sold under misrepresentation and by unlicensed agents, is being returned to 13 Fresno county residents by the Chatsworth Land and Building corporation, Ed Kanitz, manager of the Better Business bureau, announced yesterday. Checks from the

 In 1925 Willard Marble was offering prizes of free lots at "Cuesta by the Sea" (Morro Bay) for the completion of a cross-word puzzle.





- In 1928, Deer Lake Highlands salesmen operated a booth at the Fresno County Fair.
- They offered a first prize of \$715, to be applied on a purchase of a lot.
- Following the fair, the salesmen called on at least 25 people informing them they had won the first prize. They then called on the housewife, when possible, attempting to get a signed contract using high pressure methods.



- In 1933, "Willard Investment Co" drilled a well at Deer Lake Highlands.
- The well was called "Sweet #1", his wife's maiden name.
- No oil was found.
- The hole was plugged in 1937.

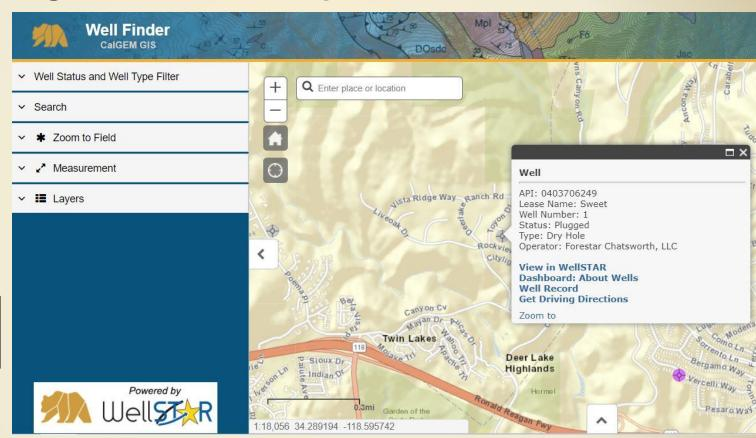
Wildcat Exploring

Official reports from the Willard Investment Company's wildcat well, known as the Deer Lake Highlands project, on Sec. 6, 2-16, near Chatsworth, indicate that the well is exploring ahead slowly at approximately 2500 feet.

This well, which has been drilling for a considerable period of time, stopped to make a water shut-off test at 1600 feet, and tried for production at approximately that depth, but proved to be wet, at the same time failing to yield petroleum in quantity.

The entire 44
 page Well
 Record file on
 the history of
 the Willard Oil
 Well can be
 found at the
 <u>California Well</u>
 Finder

Note: right-click the link above to open in new tab



- In 1930, Willard Marble was associated with the Consolidated Building and Loan Association.
- A 1933 trial accused him of Grand Theft for stealing \$25,500 from the firm.
- In 1936 he was in San
 Quentin serving a term of
 1 to 10 years for Grand
 Theft.
- He was paroled in 1938 and discharged in 1940.



1936 Willard Marble San Quentin Prisoner # 58960



Robert Stacy-Judd Twin Lakes Park Architect



1930 portraits, Source: Art, Design & Architecture Museum at the University of California, Santa Barbara

- Robert Stacy-Judd was an English architect involved in the Mayan Revival, an architectural movement that flourished during the 1920s and 1930s.
- This style drew inspiration from the art and architecture of pre-Columbian Mesoamerican civilizations.
- One of Stacy-Judd's best-known works is the Aztec Hotel, which was built in 1924, on the U.S. Route 66 in Monrovia, in the San Gabriel Valley, California.

Robert Stacy-Judd Twin Lakes Park Architect



The Aztec Hotel and Mayan Bar and Grill 311 W Foothill Blvd, Monrovia, CA 91016

Left: Stacy-Judd artist rendering of the Mayan Drive Entrance Arch

Right: 1937 photograph of actual entrance



The Entrance Arch was destroyed by a brush fire in Sept 1954

TWIN LAKES PARKMILE

A photograph from the Stacy-Judd collection at UCSB


"The Tract Office", also known as the Administration Office or Mayan Observation Building



Closeup of the Tract Office



Photo from the Sales Brochure, The Mayan Observation Building on the south shore of Raymond Lake



View of The Mayan Observation Building showing its Location on The South shore of Raymond Lake

Robt. B. Stacy-Judd Architect

George Haight named the Devil canyon lake after his son Raymond, who in 1934 would run for governor in California.




Mayan Observation Building front door 1960's



Mayan Observation Building window 1960's

Mayan Observation Building East Side 1960's

1960's photos by Neil Jack




Twin Lakes and Deer Lake Highlands Sales Brochures

The Twin Lakes Sales Brochure Pgs 4 & 1

1927 Brochure Source: CSUN Digital Collections





The Twin Lakes Sales Brochure Pgs 2 & 3

Southern California's "GARDEN of the GODS"

Southern California has many beautiful places that fill the bill but few near at hand.



hippy is the man and his family acho have not forgottom the says of the great outdoors.

Interesting FACTS Concerning TWIN LAKES PARK

Close to City

1. Only 25 miles from Hollywood, adjoining the City Limits, at the entrance of the Santa Susanna Pass, overlooking the fertile San Fernando Valley, about a mile north of Chatsworth.

Lake and Mountain Playground

2. It is the nearest Lake and Mountain Playground to Los Angeles to those who desire a Mountain Retreat or Estate.

Your Private Park

3. It is a home and fodge owner's Private Park with two beautiful Lakes, about 125 acres in area, surrounded by hills, where you find the most grotesque and picturesque rock formations, and miles of densely wooded canyons, abounding in game and where there is room for five thousand homes, with good roads to each lot.

Amusements

4. The Park has already been improved with roads and paths, picnic grounds, tables and ovens, with water and electricity, with comfort stations, and observation building. The Lakes have been stocked with bass and perch and supplied with boots and made attractive for bathers and swim-

Fish

5. There are fish for every property-holder and fishing is permitted the year round.

Elevation

ing the Park has from 1400 to 2500 feet elevation, which in sures cool and pure air and instills renewed vigor to combat the vicissitudes of man's pursuits, even if visited only on week-ends. after an hour's drive # over paved roads.



Ownership in Twin Lakes Park differs from other investments.

1. Ownership en-titles you to Mem-bership in Twin Lakes Park Country Club without the payment of any initiation fee.

2. Membership gives you and your family mestinged use of all that the Park represents and offers, so that your invertment dramimmediate interest in the pleasures you derive thereform,

S. An lets are now offered at a low cost, you are farsighted enough to realise the increase in value, when thousands of homes have been built, and the present program of further improve-ments has been carried out.



One of the beautiful Lodges in Twin Lakes Park (Mayon-Antec Motif)

25% of all sales is set aside for improvements. There are no assessments to property owners. Deeds are issued by Security Title Company

Here is Food for Thought

When you com-pare the desolute and arid aspect of the hills surrounding Los Angeles before Beverly Hills, Hollywoodland, etc., were created, you can visunline Twin Lakes Park, with its Lakes and natural beauties. in a few years hence.



View of The Mayan Observation Building showing its Location on The South shore of Raymond Lake

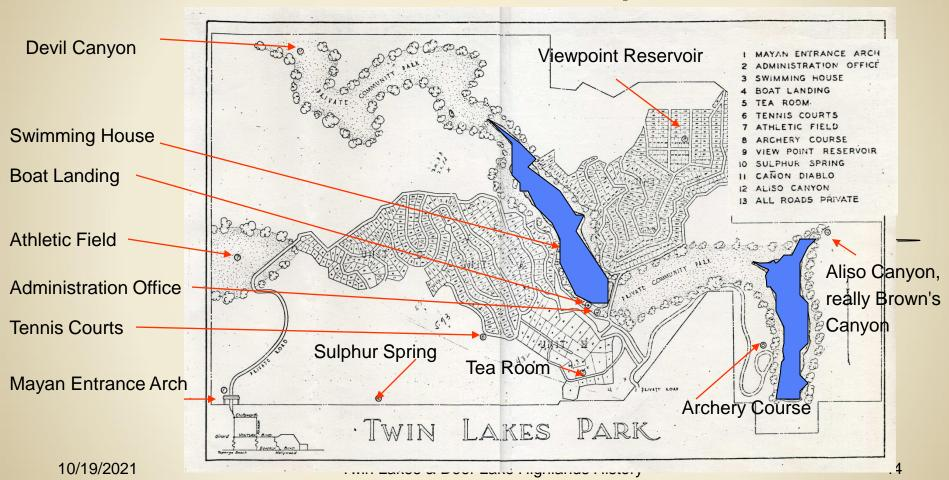
Robt. B. Stary-Jund

YOU MATCHOOSE FROM A ONE HUNDRED DOLLAR CAMP SITE TO A TWENTY-FIVE THOUSAND





Twin Lakes Park Map



THE MOST UNIQUE COMMUNITY IN ALL AMERICA


From the ancient Aztec and Mayan Indian races we borrow the mode of architecture for Twin

Lakes Park, not only for the club house and community buildings, but for individual dwellings as well.

Inexpensive, yet attractive, and comfortable, this type construction should bring worldwide distinction to Twin

Lakes Park. So far as we know, Twin Lakes Park will be the only community in America of this type. An architectural board advises and approves all designs.

We can show you beautiful Mayan Lodges costing less than \$1000 including the lot.






Crest of Twin Lakes Park Country Club



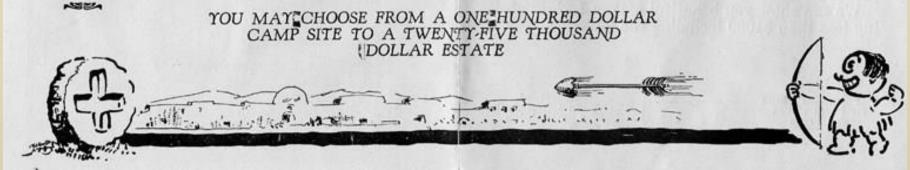
Here is Food for Thought

When you compare the desolate and arid aspect of the hills surrounding Los Angeles before Beverly Hills, Hollywoodland, etc., were created, you can visualize Twin Lakes Park, with its Lakes and natural beauties, in a few years hence.




View of The Mayan Observation Building showing its Location on The South shore of Raymond Lake

Robt. B. Stacy-Judd Architect



Southern California's "GARDEN of the GODS"


Southern California has many beautiful places that fill the bill, but few near at hand.



Happy is the man and his family who have not forgotten the 10ys of the great outdoors.

Ownership in Twin Lakes Park differs from other investments.

- 1. Ownership entitles you to Membership in Twin Lakes Park Country Club without the payment of any initiation fee.
- 2. Membership gives you and your family unstinted use of all that the Park represents and offers, so that your investment draws immediate interest in the pleasures you derive therefrom.
- 3. As lots are new offered at a low cost, you are farsighted enough to realize the increase in value, when thousands of homes have been built, and the present program of further improvements has been carried out.

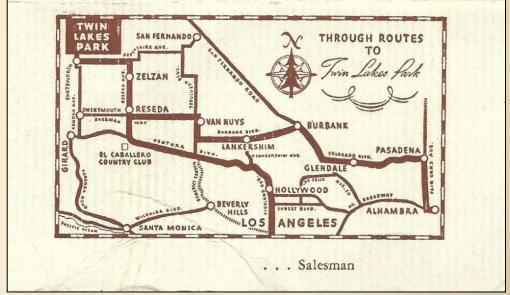




in Twin Lakes Park (Mayan-Aztec Motif)

Twin Lakes Business Card





The Deer Lake Highlands Sales Brochure Pgs 4 & 1

1927 Brochure

Source: Alfred Beridon

May 2021 CHS Newsletter

DEER LAKE HIGHLANDS

"THE HOLLYWOODLAND OF CHATSWORTH"

Ideal Residential—Resort Homesites



HE Hills of Hollywood occupy, in a larger way, the same position as DEER LAKE HIGHLANDS to Chatsworth. A few years ago all of HollywoodDER could be bought for \$135,000.00. Today it is worth over \$40,000,000.00. Were it not for the magnificient system of roads the owners would still be looking for buyers. So don't underestimate the value of the miles of boulevards that have been built and will soon be in and around Chatsworth; and don't underestimate the value of you, as a buyer, of Deer Lake Highlands property.

"TIME IS MONEY"

Rapid Transit Saves Time-You make the Money

Los Angeles, Lankershim and their sister cities fully believe that the man who said, "Time is money," knew what he was talking about, and that is why they secured the services of those nationally known Traffic Engineers, Kelker and Deleuw of Chicago, to to submit

Plans for Rapid Transit

Between Los Angeles and San Fernando Valley points. According to Los Angeles and Burbank papers the estimated cost of the system will be less than \$5,000,000, while the increase in the value of real estate will be startling to those not familiar with the rof great boulevards, of automobiles and rapid transit facilities, or electric car lines.

What Athur Brikbare suns about outnine land:

"Learn from Germany's once Crown Prince, back on his landed estate at Oels, that it pays to own a piece of this solid earth. His hope of the crown is gone, or dim, and gone his military hat with skull and cross-bones on it. His millions, or billions of marks, if he has them, will not buy enough to feed the daschhunds at his feet.
"Own a piece of the earth, take Voltaire's advice, 'Let us cultivate our garden and you may laugh at the fall of the mark, or the rise of the bolsheyism."

and you may laugh at the fall of the mark, or the rise of the bolshevism."

Real estate agents, here is your Text: "There is No Real Security Outside of Real Estate"

There is no better place on this whole continent to own land than in Southern California. There is no life insurance in the world that is as safe for your family and your own old age.


PRICES \$400 TO \$1250, Improvements Included GOOD ROADS, GRADED STREETS, WATER, ELECTRICITY, ETC., ETC.

Improvements now being installed

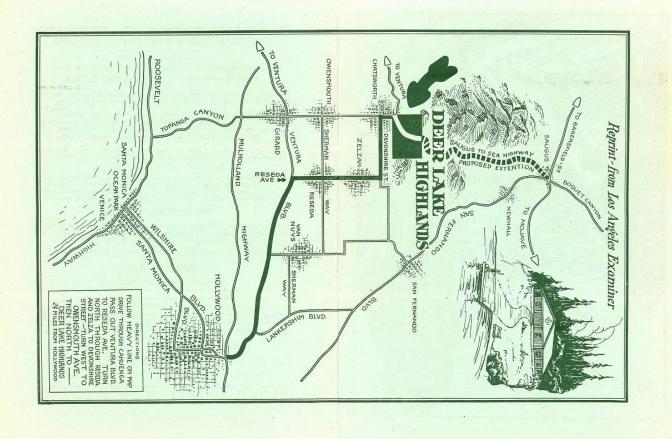
CHATSWORTH LAND AND BUILDING CORPORATION

Phone WEstmore 9431

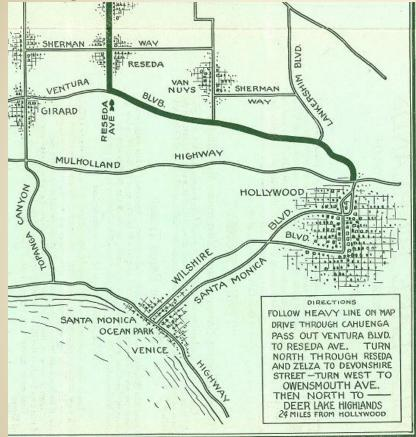
1054 South Grand Ave., Los Angeles, Calif.

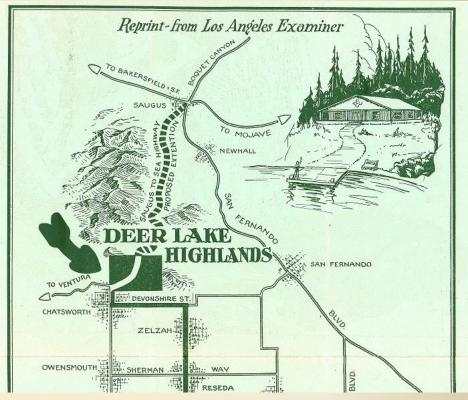


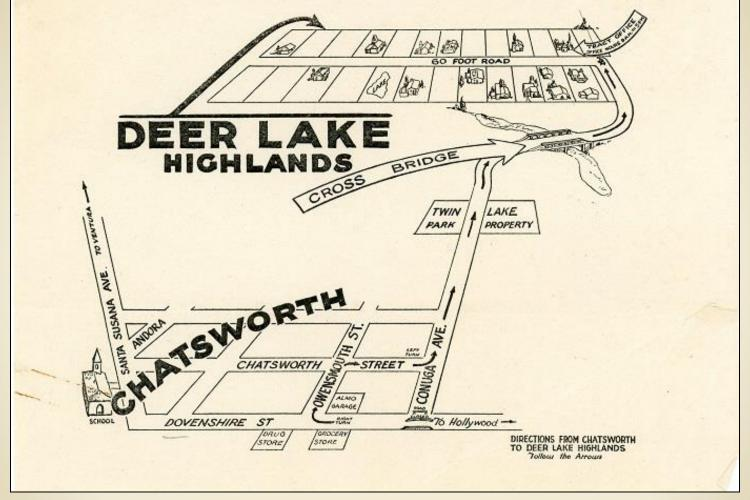
The Deer Lake Highlands Sales Brochure Pgs 2 & 3



Map Rotated - The Deer Lake Highlands Sales Brochure Pgs 2 & 3







Postcards and Photographs

Boating in upper Twin Lake, Mayan Observation Building at upper right.

Dam with guardrail at left.

Notice some of the following photos are postcards in a numbered series



Twin Lakes & Deer Lake Highlands History

Joseph Harry Lamson, Jr. lived in Tujunga with his wife Alice, and was a professional photographer.

He started taking photographs in 1913 and continued to take photographs of people, buildings, and landscapes until the 1940's. (source: CSUN Oviatt)

Many of the following postcards are numbered and have Lamson's signature (Lamson Photo) at the bottom left.









10/19/2021

Twin Lakes & Deer Lake Highlands History



Twin Lakes & Deer Lake Highlands History



10/19/2021

Twin Lakes & Deer Lake Highlands History

Twin Lakes Devil Canyon Bridge

1976

Observation Bldg is gone

View west



A baptism at the upper Twin Lake, Easter Sunday, 1934.

Jim Summers' parents,
Alex and Jessie
Summers, were
baptized by Reverend
Harold Preston of the
Chatsworth Community
Church, known today as
the Pioneer Church.

They walked into the lake near the north end, view is northwest, away from the Bridge/Dam






10/19/2021

Twin Lakes & Deer Lake Highlands History







Twin Lakes & Deer Lake Highlands History



Twin Lakes & Deer Lake Highlands History





10/19/2021

Twin Lakes & Deer Lake Highlands History

Advertisements and sales techniques in the 1920's

Deer Lake Highlands Sales Efforts local and out of area

DEER LAKE

25 Miles from Hollywood HIGHLANDS 1 Mile from Chatsworth.

660 Feet from Los Angeles City Limits
Wooded Lots—View Lots

SPECIAL ADVERTISING COUPON

DEER LAKE HIGHLANDS CO.

604 Lincoln Bldg., Los Angeles, Calif. I am interested in your advertising offer whereby I may earn a two hundred dollar credit on the purchase of a lot, half acre, or acre, at Deer Lake Highlands.

Name saccommentation some services and services

Addres

1926-01-30 LA Evening Express

Earn \$200 credit on the purchase of a lot, half acre, or acre

25 Miles from Hollywood, 1 mile from Chatsworth

1926-04-26 Deer Lake Highlands Lot coupon in the Salinas newspaper

Every holder of a coupon attending the theater has the opportunity of securing a \$275 lot for \$89.50 at DEER LAKE HIGHLANDS (Near Hollywood)



TWO BIG DAYS Today and Tomorrow

BUSTER KEATON in

"GO WEST"

Also "The Adventures of Mazie and Comedy

EVERY HOLDER OF A COU-PON ATTENDING THIS THEA-TRE TONIGHT, WILL HAVE THE OPPORTUNITY OF SE-CURING A \$275.00 LOT FOR \$89.50 AT DEER LAKE HIGH-LANDS.(Near Hollywood).

GET YOUR TICKETS AT THE

DOOR

FRIDAY ONLY

"THE PENDLETON ROUNDUP"

The Official Pictures of the Pendieton Roundup NO RAISE IN PRICES

Deer Lake Highlands Sales Efforts out of area

1928-09-19 newspaper ad:

Deer Lake Highlands 10 free club memberships worth \$500 at Tulare County Fair. Plus a \$500 lot for only \$285.

Do Not Fail to Register

DEER LAKE HIGHLANDS COMPANY

when you attend the

Tulare County Fair

10 VALUABLE CLUB MEMBER-SHIPS VALUED AT \$500.00 GIVEN AWAY FREE

and a combination offer of a limited number of \$500.00 lots, appraised and insured by Federal Land Value Insurance Co., with a country club membership valued at \$500.00, for

Advertising \$285 Price

Do Not Fail to Register and Acquire a Valuable Premium

Twin Lakes Park Sales Efforts all local

SOMETHING NEW AND INSPIRING Next Week

TWIN LAKES PARK, will be thrown open to the public, 45 minutes from Hollywood. We will have over 100 sales people, All sales managers & district managers will be selected from the ranks of salesmen. Swimming, Fishing, Boating, Tennis, Dancing, etc.; will be available to every purchaser of a lodge site in this Park. Lots from \$100 up, Makes everyone a prospect, Liberal commission should enable every man to make \$100 per week at least. Apply at 930 NO. WESTERN AVE.

1927-04-25 Twin Lakes Park opening LATimes

\$100 and up, amenities available to every purchaser of a lodge site

MOUNTAIN, RESORT, LAKE Property—Sale. Exch., Etc.—62 25 MILES FROM HOLLYWOOD TWO BEAUTIFUL LAKES Fishing, swimming, boating, tennis, etc., in a great private park. Lots \$150 and up on easy terms, Magnificent and unusual scenery, Water to

TWIN LAKES PARK 930 N. Western ave. HE. 2704.

each lot and privileges of park to

1927-07-12 LATimes

purchasers only.

25 miles from Hollywood, Two Beautiful Lakes. Lots \$150 and up, water to each lot and priviledges of park to purchasers only.

Twin Lakes Park Sales Efforts all local



1928-05-19 LA Evening Express

Archery Exhibition Sunday by

Chief Little Bison

1928-06-29 Pasadena Evening Post

Full page ad on Twin Lakes, 4th of July Dance with Orchestra, 8 miles of roads have been built, water and electricity to every lot.



Twin Lakes Park Sales Efforts all local

CHIEF INSTRUCTS BOYS IN ANCIENT ART OF ARCHERY



Above, Chief Little Bison showing how his ancestors brought only 25 miles from Hollyw down the lordly buffalo in days of yore. Twin Lakes park was Mayan village is being creat the scene of this gathering.

Second only to the enthusiasm of interest at Los Angeles' nearest of hard driving over poor which swimming and other aquatic and newest mountain playground. and heavy grades. "Plan to sports are receiving at Twin Lakes. Chief Little Bison is the reason. Twin Lakes this week-end,"
Park, archery offers a high point The chief is a regular week-end invitation of Mr. Woods.

TIRGE OPENING OF NEW ROAD

The Mines field, established by he City Council recently as the municipal airport, will be reached from Wilshire district, Hollywood, Beverly Hills directly by Highland and La Brea avenues when they join as one important boulevard over Baldwin Hills,

This is another reason Los Angetate, why this boulevard should be pened at as an early date as pos-

Already, they point out, Mest drive has carried over 20,000 cars daily, and when Highland-La Brea mand which should give this much needed highway an equal amount

The route outlined for these im-portant boulevards will traverse this district a direct, quick outlet to Hollywood and San Fernando

visitor at the park in the Santa Sufollowing of adults and children now eager to learn more about bows

According to John Woods, sales manuger of Twin Lakes, archery contests, horseback riding, swimming and boating will be available for all visitors at the park every. Sunday for the balance of the summer. Here in the region famed as


California's "garden of the one mile north of Chatsworth those who enjoy mountain re tion without the necessity of

1928-08-04 LA **Evening Express**

Chief instructs Boys in Ancient Art of Archery

Rush Development of Twin Lakes Project

An explanding reconstitued center to the plus of developers of Yorks Labor Park in the continuent corner of San Formando Yaffer.



1928-08-24 Van Nuvs News

25 mountain homes have been built already. 100 acres of common grounds, and 500 acres of subdivided land.

enjecty-at the extreme northwest-area. suitable for betiting, beating and goldends, and held for the use of

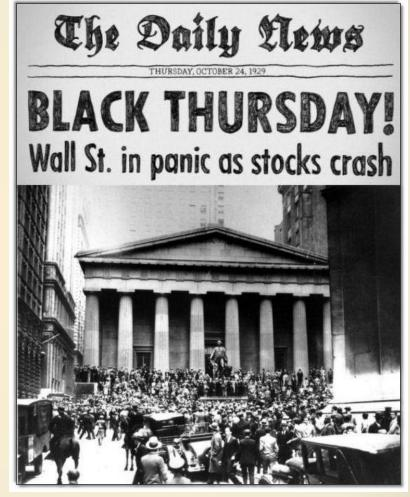
take Van Mays and a single calle provinceds, while the program for to so during about the same than

Much invocable attention is being justs the thousands from Chats; the entering year cutts for an and given the new repressional develop- which regulation some of the west placed expensions of all least 675,000 ment project of Twin Labor Park, picturespic terrain of the places in the development work. Already mountain playeround in the rogged polyer. Suchs Suntry, Marchain beleate the mountain bosses baye

been bold, and it is stated, some ern edge at this Personals Valley. Wester the part trieff is a 105-100 of 500 others plan the creation Location, with two bewelfed leave nearwation set and for pierio of rabbin and busine to the future.

kindred water sports, with exceled property owners, in the district. Smallers bring was stort sideexceptes for Linksig, Scraphack rice Surrelating this are more than plut its 5400 cars of Palian squares ing and the like ciese in the new last acres of chalce haid which is about September I. The Militabters of Valley candidate-their and being subdivided by the sales one. Walla While district in Washingto the accountrements of Terin Labors many, some two opening of Terin One will begin railing the 1900 Ladge Park, apprendicately \$150,000 core two years earlier and the The project is but twenty rates has been expended in chapter in- Taking souther his street 200 care

- The marketing and sales efforts for both developments differed.
- Twin Lakes was touting existing and future improvements, while Deer Lake Highlands was promoting sales at non-local county fairs.
- The October 1929 stock market crash ended the Roaring 20's.
- There were no promotional advertisements of Deer Lake Highlands or Twin Lakes after 1929.



The History of
Twin Lakes
and
Deer Lake Highlands

1928 UCSB aerial Twin Lakes



1928 UCSB aerial Deer Lake Highlands



1940/41 Topographical Map

1940/41 Chatsworth/Zelzah Topo map. Each black square identifies a home/building. The brown lines signify a change in elevation of 50 ft.

Notice Mayan Drive at left.

There are 23 homes/buildings in Deer Lake Highlands, and a lake circled in blue.

There are 46 homes/buildings in Twin Lakes -- 10 north of the dam/bridge, 36 below the dam/bridge. Raymond Lake is circled in blue, Brown's Canyon Lake is silted up, circled in blue.

County Fire Station 75 is circled in red



1927 Deer Lake Highlands Boy Scout Cabin


In Oct 1927, the Van Nuys News reported that a Boy Scout cabin will be completed soon at Deer Lake Highlands.

It will have a large fireplace, a 20x30 living room, and a 10x10 kitchen.

SCOUT CABIN TO BE FINISHED SOON

Work on the Boy Scout cable at Deer Lake Highlands is progressing rapidly. The residents of the communities of Chatsworth, Weeks Community, Owensmouth and Reseda have given generously to the project and the Legion men of the Owensmouth post are doing the work. About twenty of the men worked Saturday. They have the foundation in. They expect to put the cabin up very soon. consist of a large living room 20 feet by 30 feet, with a large fireplace at one end and a 10 by 10 kitchen.

1927 Deer Lake Highlands Boy Scout Cabin





"Troop 10" written in foundation

2014 Photos of remains of the 1927 Reseda Boy Scout Troop 10 cabin at Deer Lake Highlands

1920's-40's

In Aug 1928, one newspaper reports 25 mountain homes have been built in Twin Lakes.

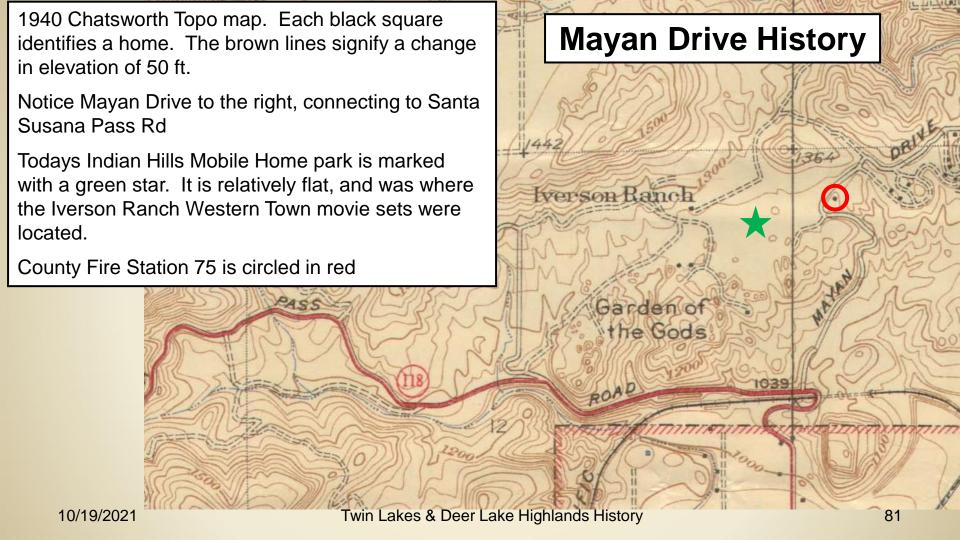
In 1931 a rural postal route was sought, as the Twin Lakes Park district was changing from a summer resort to a home section, and fifteen families made application for mail service.


During the depression of the 1930's, owners were unable to meet taxes on the lots, and the Twin Lakes company paid the delinquent taxes and took title.

Approximately 59 homes were built by 1940.

Jim Summers states that after a heavy winter in the late 30's, the lower lake at Brown's Canyon silted up to the level of the dam.

Around 1947, Raymond Lake went dry following a drought. In 1948, the gate on the Devil Canyon dam was opened, and is still open today.





1937 photos of the front and back of the Twin Lakes Park Entrance Archway, located 80 feet north of Santa Susana Pass Road.

Mayan Drive was accessible from Santa Susana Pass Road before the continuation of Topanga to the 118 freeway in the 1970's.



1933 Stoney Point, looking south.

Twin Lakes Park Entrance Archway on Mayan Drive is identified with red arrow.





10/19/2021

Twin Lakes & Deer Lake Highlands History

34

Enlargement of the previous slide.

Mayan Drive entrance archway has been removed, but the foundations for the arch are identified by the red arrows.

The Mayan Drive Arch was destroyed in the September 24, 1954 Chatsworth fire.




From the top of Stoney Point looking north.

Topanga extension to the 118 freeway under construction, 1966.


Mayan Drive still in use.

Notice freeway buildup to the upper right.

Also note the water tank for the mobile home park at the upper left.



- This 1937 photo
 was taken from
 Mayan Drive about
 ¼ mile north of
 Santa Susana
 Pass Road.
- The rock formation is visible today on the east side of Topanga, just south of the 118 freeway.



Twin Lakes & Deer Lake Highlands History

Fire Station 75 History

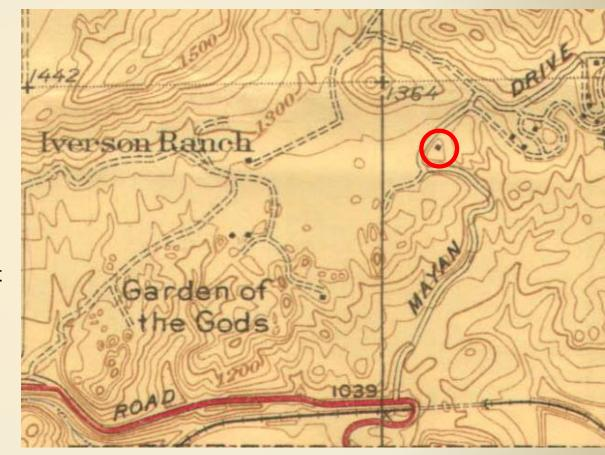
- In 1934 the Twin Lakes Park
 Company granted conditional
 use of their land to the LA
 County Forestry Department for
 the purposes of fire prevention
 and suppression.
- Fire Station 75 operated the station located at 21880 Mayan Drive from 1935 to 1967.
- The construction of the 118
 Freeway required a move to a new location.
- Today Los Angeles County Fire Station 75 is occupying an eight room converted house at 23310 Lake Manor Drive.



The photo above is circa 1934, at the southwest corner of Chatsworth and Topanga, facing west. The sign reads "LA County Forestry Dept. Chatsworth Patrol Station Soledad Division". This photo was taken before they moved to the Mayan Drive location.

Fire Station 75 History


- A 1940 Topo Map of Chatsworth. Each small square or dot represents a house.
- Fire Station 75, located at 21880 Mayan Drive is identified as the solid square within the red circle.
- The "flat" area to the southwest of the station is where the Iverson Ranch Western town movie sets were located. Today it is the Indian Hills Mobile Home park.



Fire Station 75 History

These 1937 photos from the LA County Fire Department Photo Archives show the Mayan Road location.

The picture to the right is looking south; Stoney Point is behind the water tower.




Water problems at Twin Lakes

- 1951 A new well is drilled at a depth of 200 ft., for a cost of \$3,000.
- 1951 A water rationing program limits use for domestic purposes only.
- 1955 pumps and pipe are replaced/repaired in wells #2 and #3. The Twin Lakes
 Park Company (TLPC) tells residents it may consider operating under the jurisdiction
 of the Public Utilities Commission.
- 1956 The Twin Lakes Property Owners Inc. file a Superior Court suit against TLPC asking that a license fee agreement started in 1927 be rescinded and that liens on property be removed.

Water problems at Twin Lakes

- 1957 Residents appear before the Public Utility Commission and ask that the TLPC be placed under PUC control. Sixty four residents charged their water service was frequently interrupted and that they were buying air instead of water.
- The picture at right is of Catherine Leverton and Mary Sterling holding a jar of "Muddy Fluid" for their drinking water.



Improvement in Water **Delivery Is Ordered**

The Twin Lakes Park Co. new rates to go into effect today was ordered to im- April 16. They will be \$5 prove the quantity and qual-per month for the first 300 ity of water it delivers to 65 cubic feet of water, \$1 per homes in the Twin Lakes 700 cubic feet, 90 cents per

down by the California Pub-feet, and 75 cents per 100 lic Utilities Commission, over 2000 cubic feet.

The company was told to The company will earn a rehabilitate its wells so they return of 1.29% on its inwould deliver more water, if vestment under the new sulphur is found in the wa-rates, the PUC estimates. ter, it must be aerated. .

The commission ordered the company to install aeration tanks booster pumps and chlorination equipment. The commission authorized

Park area before July 31. | 100 cubic feet for the next The order was handed 100 for the next 1000 cubic

The Twin Lakes Park Co. was declared a public utility last July following complaints

Water problems at Twin Lakes

- 1959 Residents file a formal protest with the State Public Utility Commission as water conditions do not improve.
- In 1963, a bond issue was passed by the Las Virgines Water District, establishing a water tank in Indian Springs that now supplies Twin Lakes with their water.

History continued

- As of 1962, the Twin Lake Park Co. owned about 450 lots, plus other raw acreage, totaling 200 acres. The president of the Twin Lakes Park Co. was W. L. Lawrence, son-in-law of George W. Haight.
- 1970 The Newhall-Malibu fire of September 1970 destroys about half of the 60 homes in Twin Lakes.
- 1975 A November fire hits Twin Lakes.

About 1970 Devil Canyon Dam overflow


Since that time, the county has installed a series of debris dams in **Devil Canyon to** slow and control the water flow, and catch debris





The dams are debris dams built in 1971. There is one near the southern end of Devil Canyon by the Indian Springs townhomes (Above) and 1.5 miles north by the fork with Blind Canyon and Ybarra Canyons (At the right)

(source: Tom Nachtrab, Dean Fields)



Robles photos

Dam cleanup





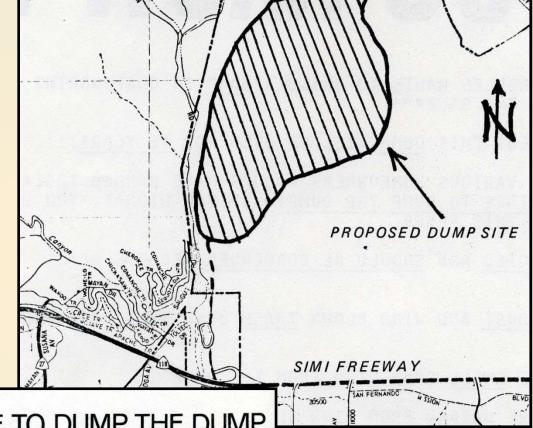


10/19/2021

Twin Lakes & Deer Lake Highlands History

History continued

- 1975 The City of Los Angeles proposes a 440 acre dump site in Brown's Canyon. 1,000 dump trucks a day for 45 years.
- Local Residents create the Dump the Dump Committee, which collects 3,000+ petition signatures
- 1977 The City Council votes 11-0 to abandon plans for the dump.





THE COMMITTEE TO DUMP THE DUMP

P.O. BOX 491 · CHATSWORTH, CA. 91311

1978 Firefighting problems at Devil Canyon Dam

- The only access to lots and homes north of Devil Canyon was the 10 ft wide, 50 ft high, 91 ft long bridge roadway, on top of a private dam bridge built in 1906. (source: 1978-06-08 LATimes)
- In 1978 the county determined that heavy firefighting equipment would not be able to enter the area.
- At that time, there were only eight homes north of the bridge, in the Twin Lakes development (none in Deer Lake Highlands)




Image of the bridge and County Fire Dept 75 at the bridge (source: Twin Lakes photo archives)

History continued

- 1978 Fire Department declares Devil Canyon Bridge unsafe for fire trucks.
 Emergency situations will be limited to small fires and rescue operations on the 10 foot wide, 91 foot long, 51 foot high roadway.
- 1979 20 photos were made identifying shoddy construction by the homeowners.
- 1989 The LA County Board of Supervisors prepares a community plan for Twin Lakes. In it background report, it identifies 304 lots, (204 south of Devil Canyon, 100 north), of which 98 are developed with single family units. The number of lots has been reduced from those created in 1927 due to the combination of small lots.
- As a result of the 1989 community plan, Twin Lakes was identified as the first LA County Community Standards District, establishing operating rules unique for the community of Twin Lakes.
- 1994 It was proposed to make Twin Lakes a gated community.
- 2008 The October 2008 fire burns another home.

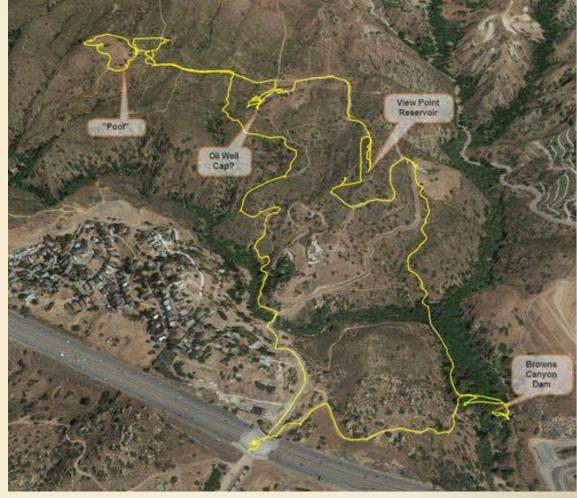
2015 Deer Lake Highlands History Hike

- On July 25, 2015, Dean Fields took a group of his regulars and a few Chatsworth folks on a Historic Hike to Brown's Canyon Dam and Deer Lake Highlands.
- The <u>History Hike</u> was well documented by Dean on facebook (follow link above), and includes over 100 photos of the hike at <u>Hiking with Dean</u>

Note: right-click the links above to open in new tab



- This was our first chance to put our feet on the ground and explore Deer Lake Highlands, soon to turn into a 314 unit housing development
- We were joined by President of the Twin Lakes POA Vanessa Waters and her husband Mark, as well as other historians.
- The hike was 4 ½ miles long, and had a gain from 1,100 ft to 1,500 ft.



Deerlake Ranch Construction


Next... A twominute video

Available on YouTube as

"Jan 2016 Deerlake Ranch Goats clear the land before grading"

https://youtu.be/ePlcj 3-v7rA

Note: right-click the link above to open in new tab



Next... A oneminute video

Available on YouTube as

"2017 Deerlake Ranch Poema Dirt Conveyor Movie"

https://youtu.be/ACpk 2cHO_oQ



Stories and Legends

- In the 30's one of the homes was a brothel, and the girls would sit around on the porch in harem pants.
- One of the homes was previously a sheriff's station, and the home next door was the jail.
 When a later owner was remodeling, he found bars in one of the walls.
- The Captain and Tennille lived in Twin Lakes on Cree Trail.

"Dec 2012 - Dear Ann:

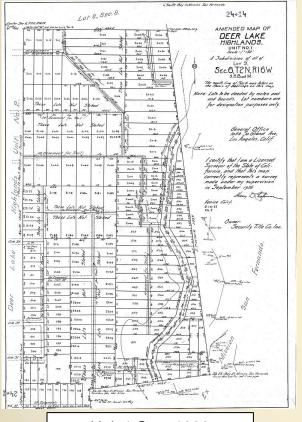
We rented the historic, tiny home on Cree Trail for a few years (\$200.00 per month). Toni wrote a hit record called THE WAY I WANT TO TOUCH YOU, and I did the arrangement for LOVE WILL KEEP US TOGETHER in that home as well. We got our A&M Records recording contract at that time (1974), and when we received our first royalties check - we moved and bought a home in Pacific Palisades.

Daryl Dragon"

Sources/Acknowledgements

- Twin Lakes residents Linda and Warren Stone, and Vanessa and Mark Waters
- Twin Lakes photographs early 1960's from Neil Jack
- Deerlake Highlands 1927 property owner documents descendant Alfred Beridon
- Hike leader and Historian Dean Fields 2015-07-25 Deerlake Highlands Hike on Facebook
- Haight-Dandridge Historic-Cultural Monument https://planning.lacity.org/StaffRpt/CHC/8-1-13/CHC-2013-1540.pdf
- CSUN Oviatt Library Digital Collections Twin Lakes Park Brochure
- Robert Stacy-Judd, Maya Architecture, the creation of a new style 1993, 166 pgs.
- <u>Deerlake Ranch Construction Videos</u>, video 1 by Deerlake Ranch, videos 2 thru 6 slideshow photos and videos provided by Philip Hodgetts (Twin Lakes resident), video 7 by Ray Vincent

Appendix – Deer Lake Highlands Parcel Maps Units 1 & 2

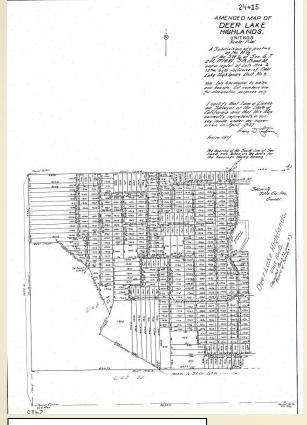


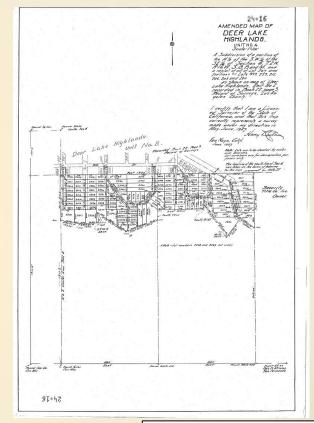
Unit 1 Sept 1926 Owner Security Title Co.

DEER LAKE HIGHLANDS. UNIT NO.2. SEC. 6 - TEN-RIGW fernia, and that this man

Unit 2 Oct 1926

Appendix – Deer Lake Highlands Parcel Maps Units 3 & 4



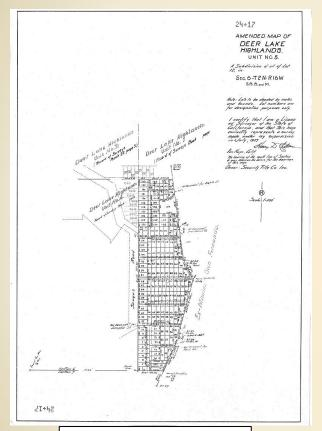


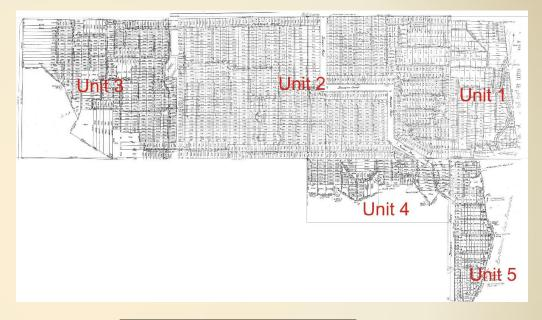
Unit 3 Apr 1927 Security Title Co. Owner

Twin Lakes & Deer Lake Highlands History

Unit 4 Jun 1927 Security Title Co. Owner

Appendix – Deer Lake Highlands Parcel Maps Unit 5 & combined units



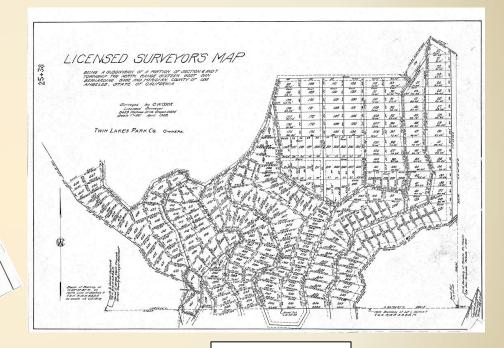


All 5 units Sep 26 to Jul 1927 2,624 lots

Unit 5 Jul 1927

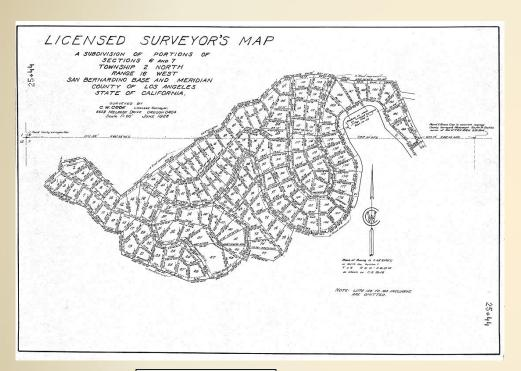
10/19/2021

Appendix – Twin Lakes Parcel Maps Unit A & Unit B

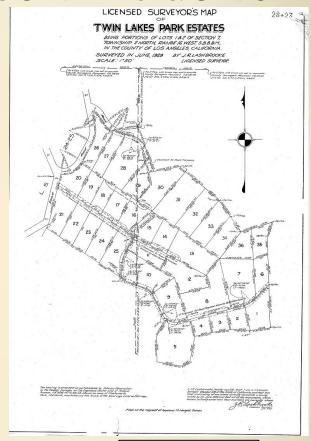


Unit A Nov 1927 Girard & Walters Unit B Apr 1928 Girard & Walters

Appendix – Twin Lakes Parcel Maps Unit B final & Unit C



Unit C Jun 1928



Unit H Jun 1929 Icadora Haight

Appendix – Twin Lakes Park Map



